


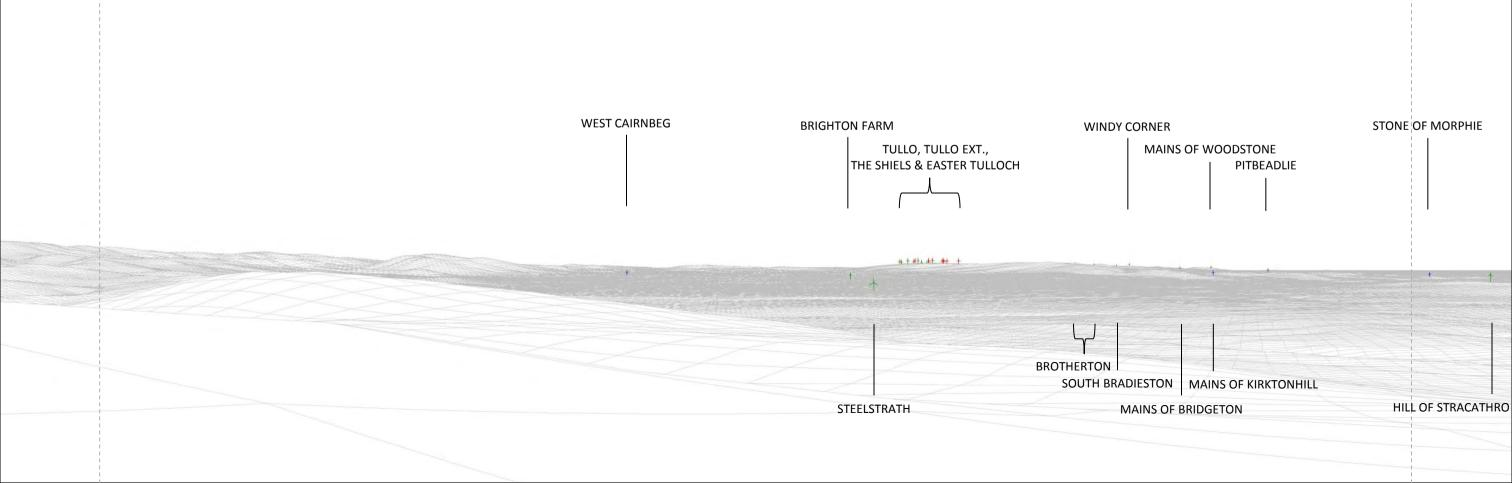


VP10A WHITE CATERTHUN - WIRELINE DRAWING



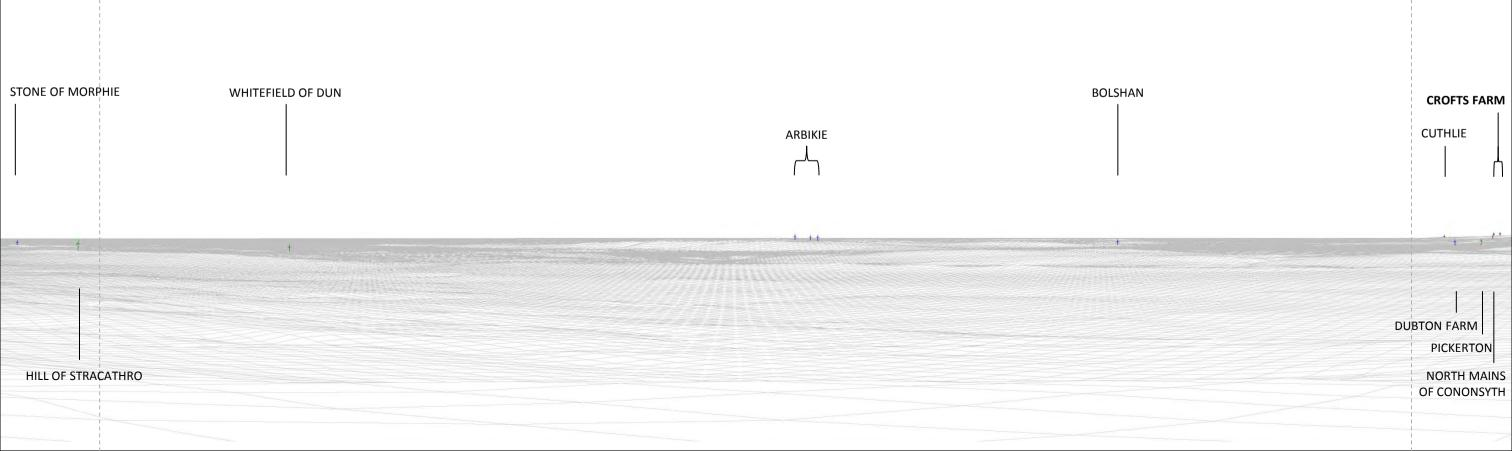


VP10B WHITE CATERTHUN - WIRELINE DRAWING



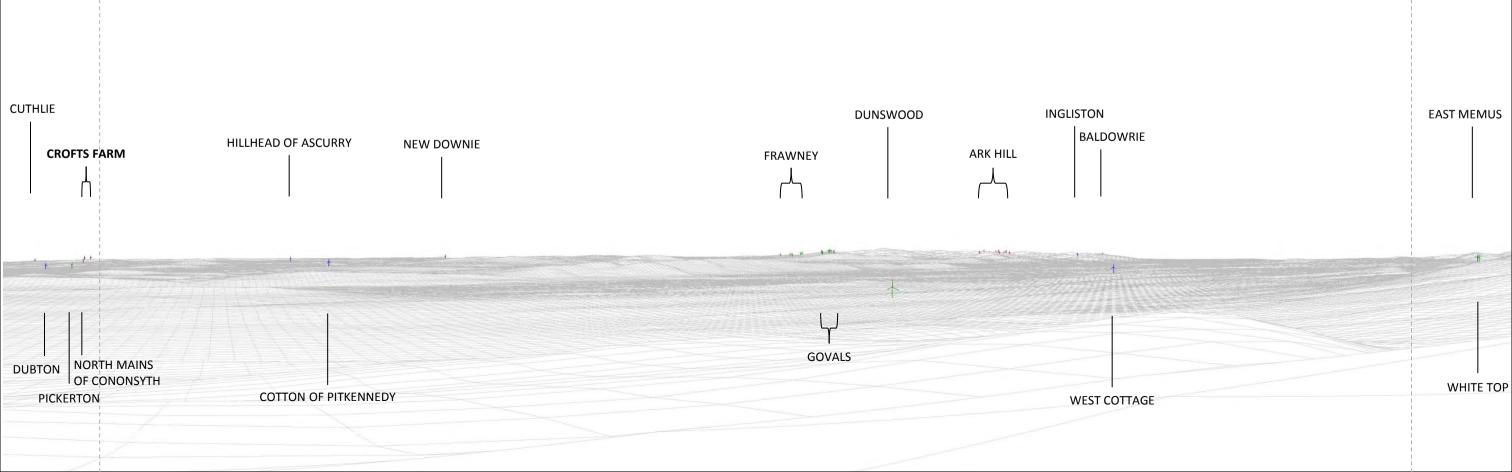


VP10C WHITE CATERTHUN - WIRELINE DRAWING



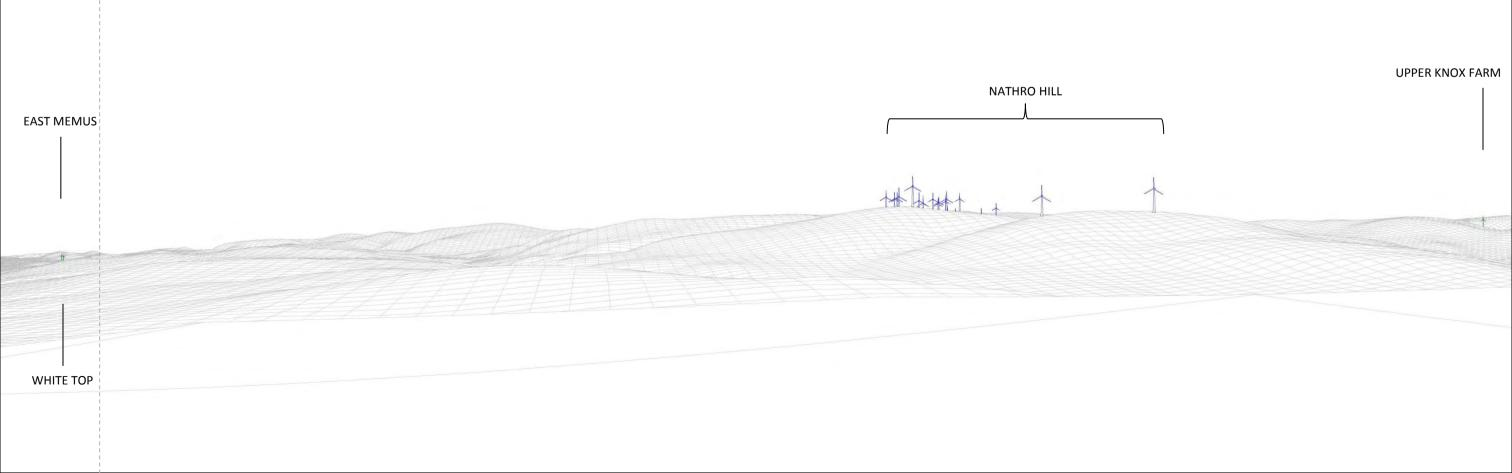


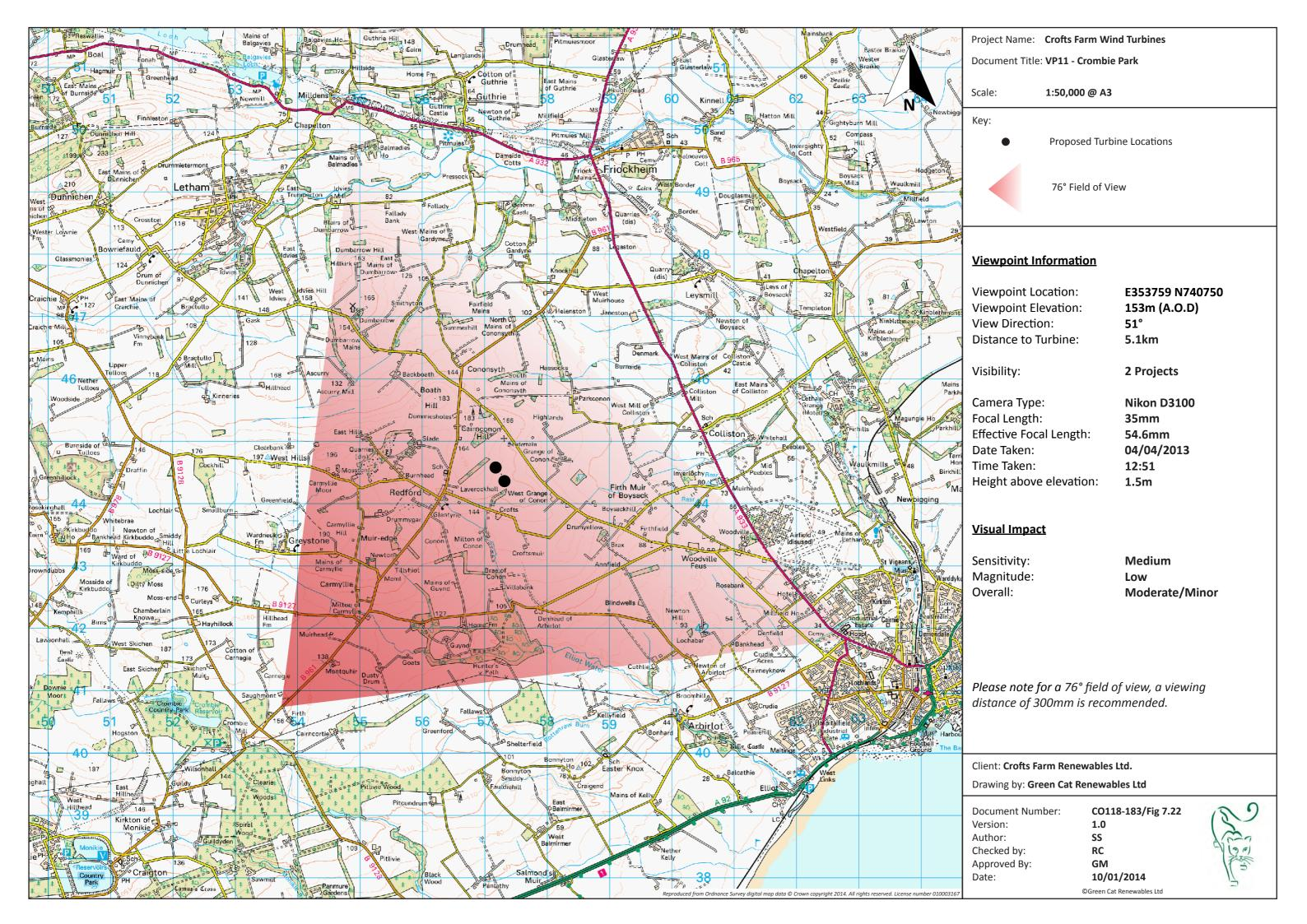
VP10D WHITE CATERTHUN - WIRELINE DRAWING





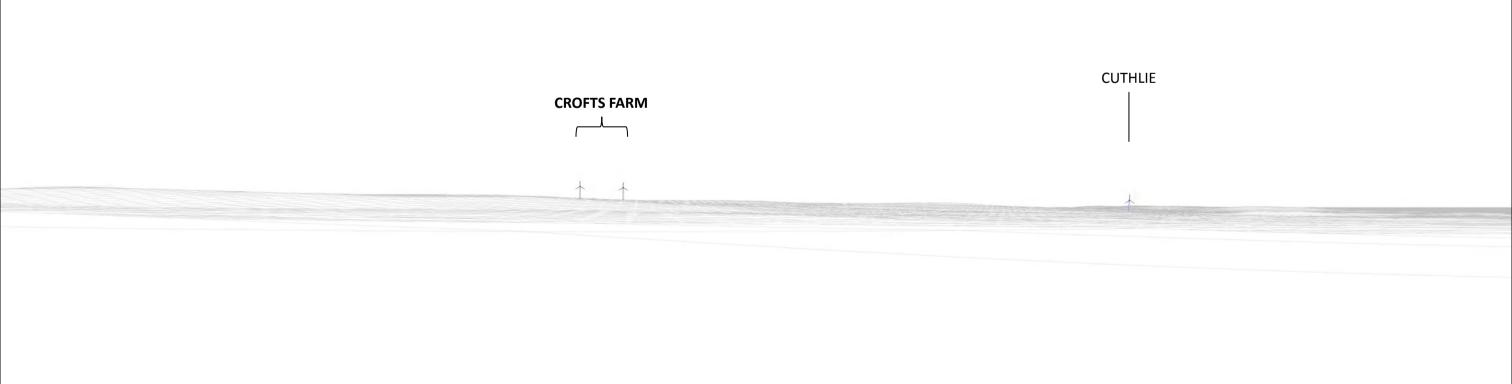
VP10E WHITE CATERTHUN - WIRELINE DRAWING







VP11 CROMBIE PARK - WIRELINE DRAWING



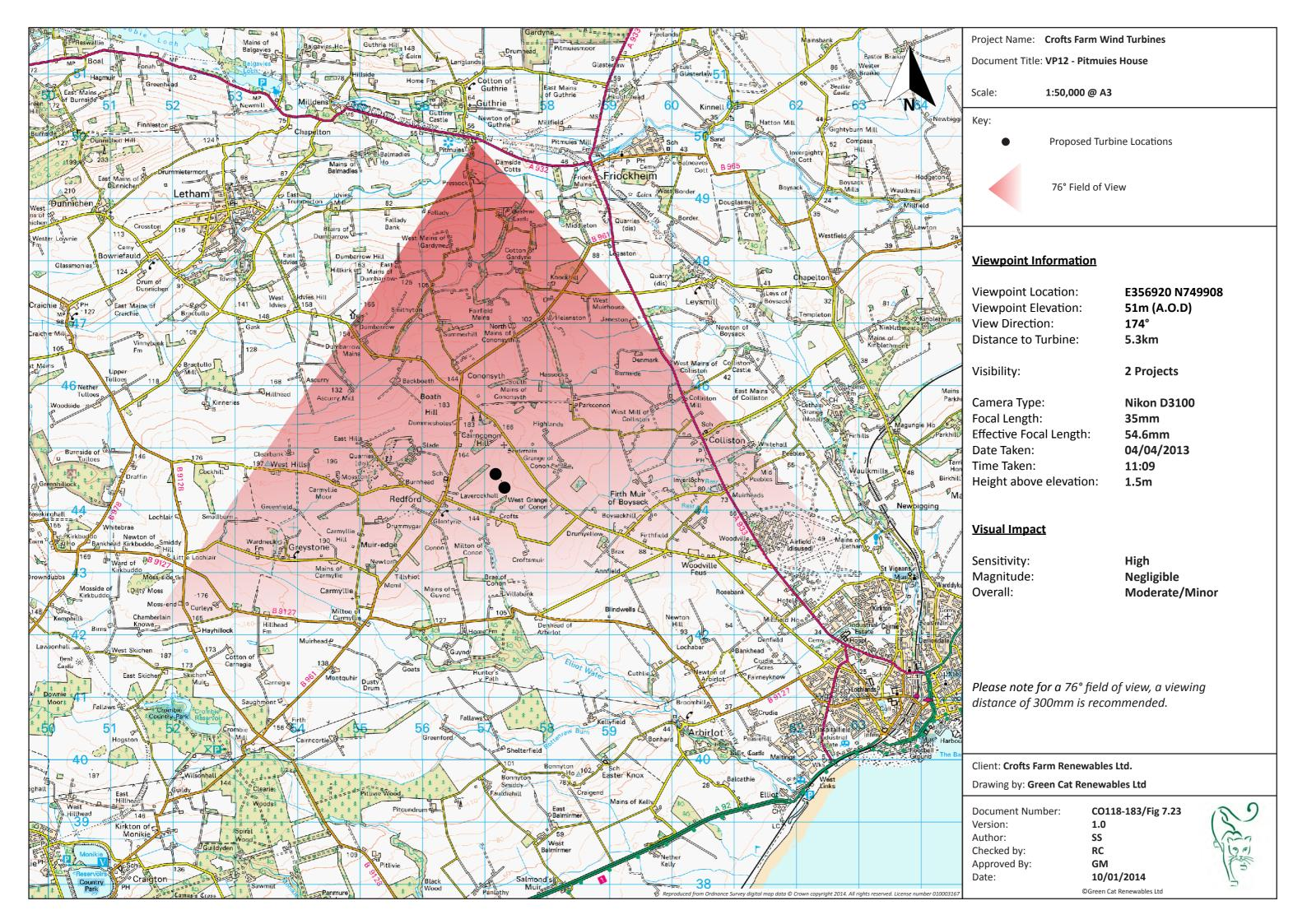
VP11 CROMBIE PARK - PHOTOMONTAGE OF PROPOSAL



VP11 CROMBIE PARK – 70MM PHOTOMONTAGE OF PROPOSAL

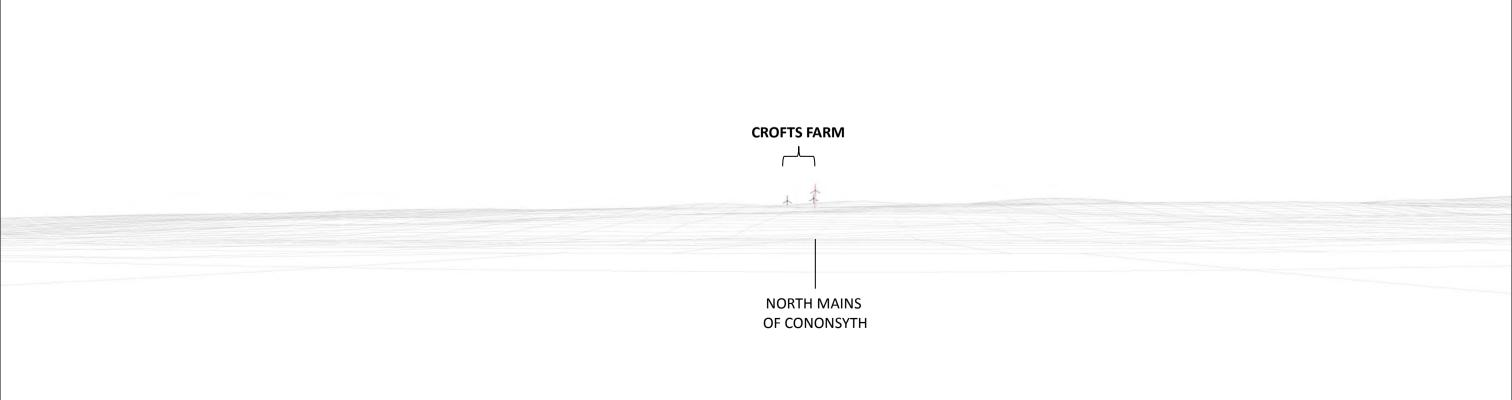


26° VIEWING ANGLE 500MM VIEWING DISTANCE





VP12 PITMUIES HOUSE - WIRELINE DRAWING



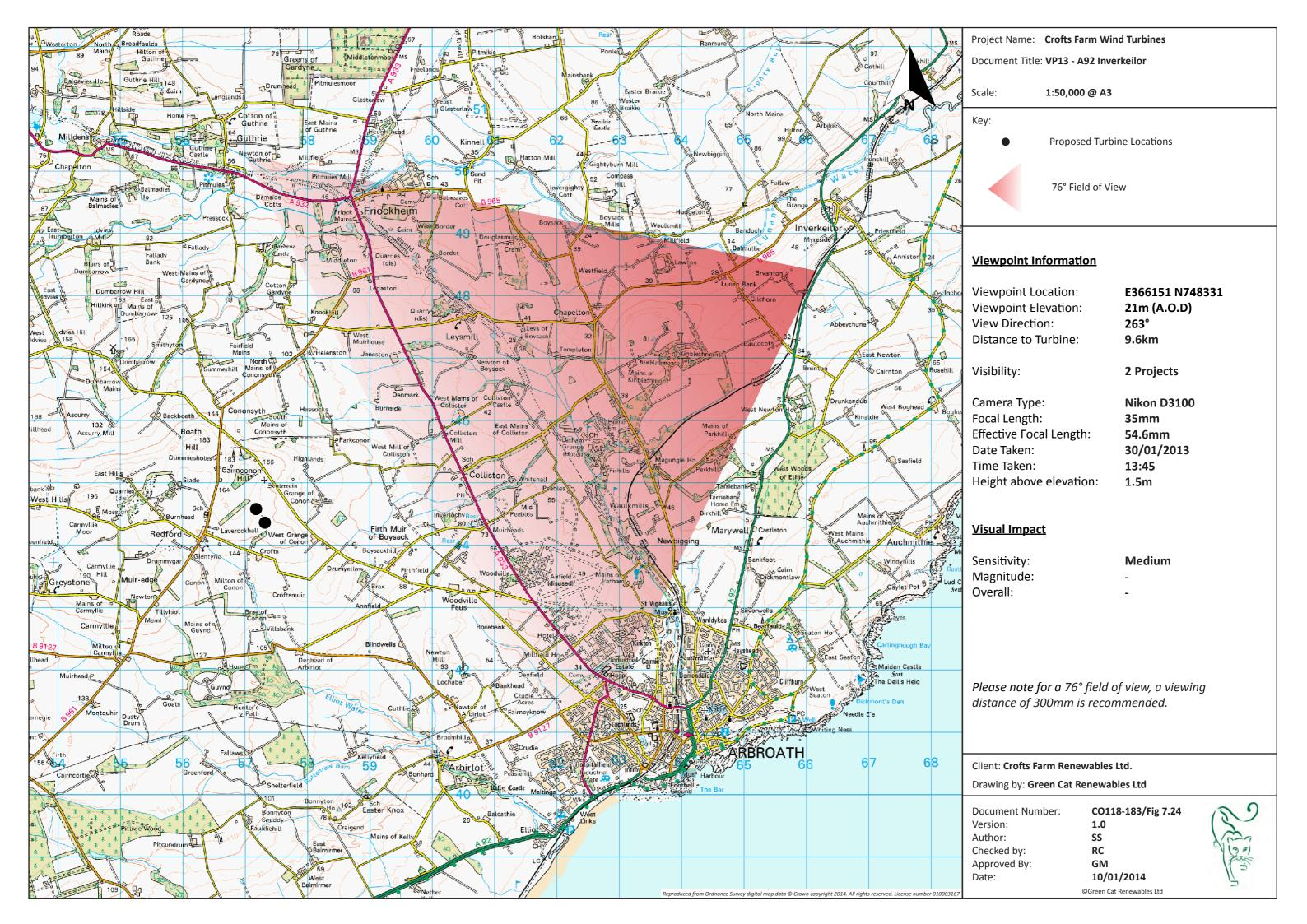
VP12 PITMUIES HOUSE - PHOTOMONTAGE OF PROPOSAL



VP12 PITMUIES – 70MM PHOTOMONTAGE OF PROPOSAL




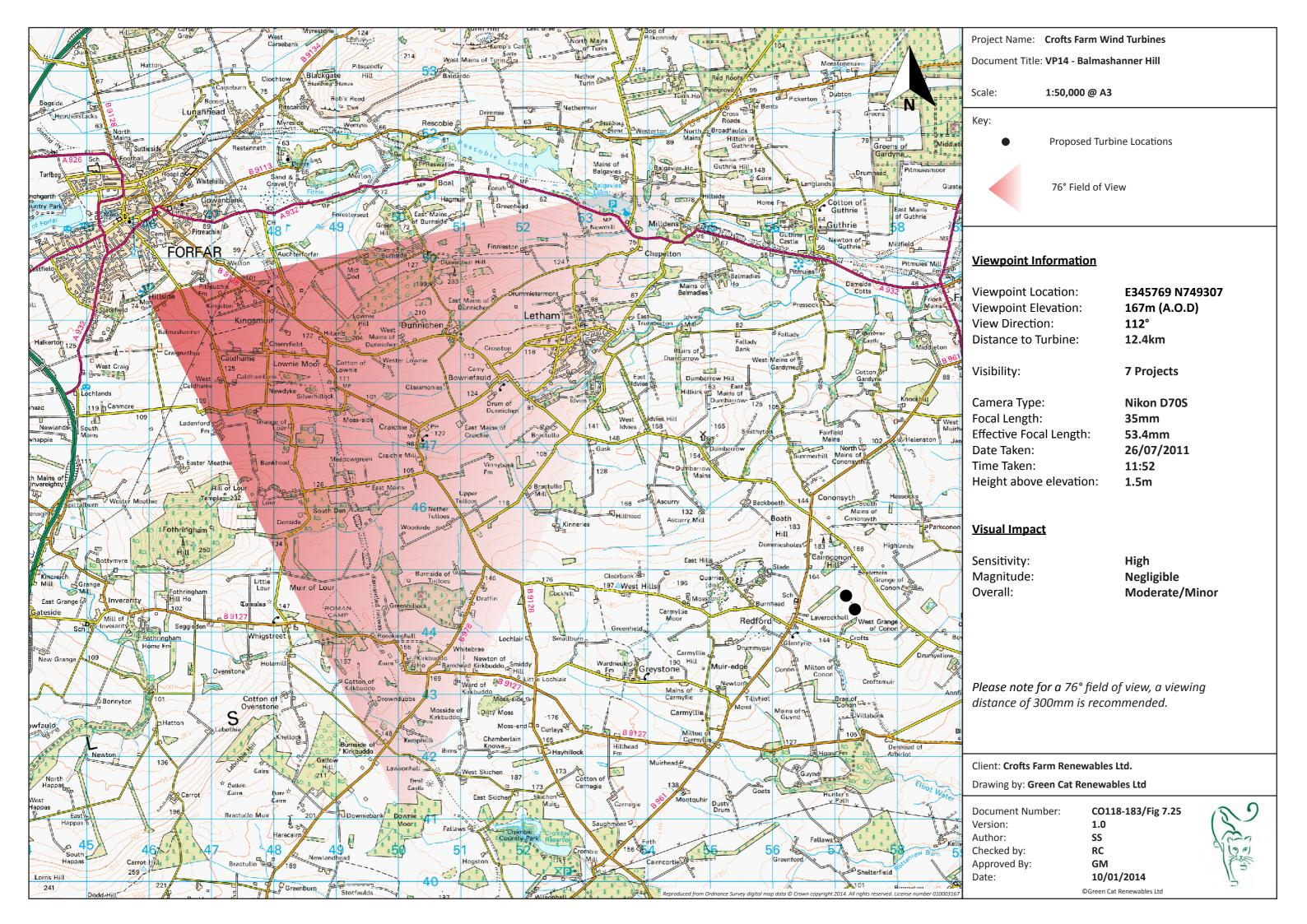
26° VIEWING ANGLE 500MM VIEWING DISTANCE





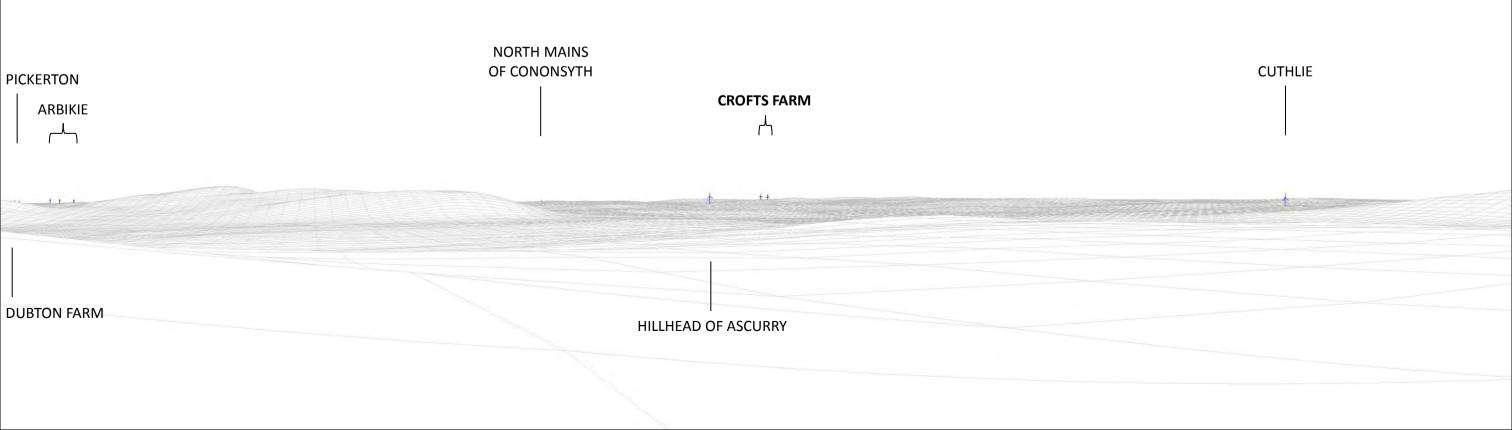
VP13 A92 SOUTH OF INVERKEILOR - WIRELINE DRAWING







VP14 BALMASHANNER HILL - WIRELINE DRAWING



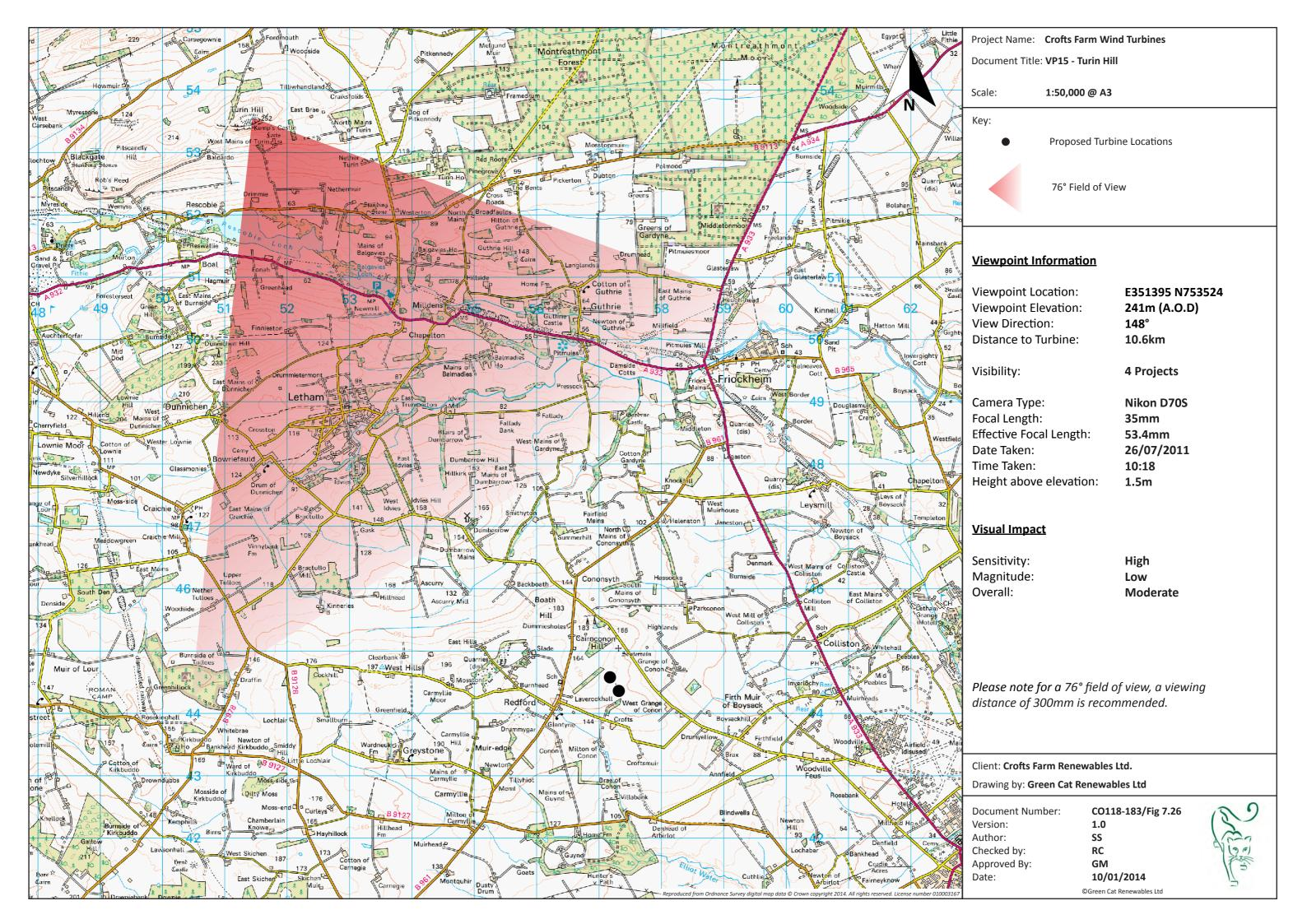




VP14 BALMASHANNER HILL – 70MM PHOTOMONTAGE OF PROPOSAL

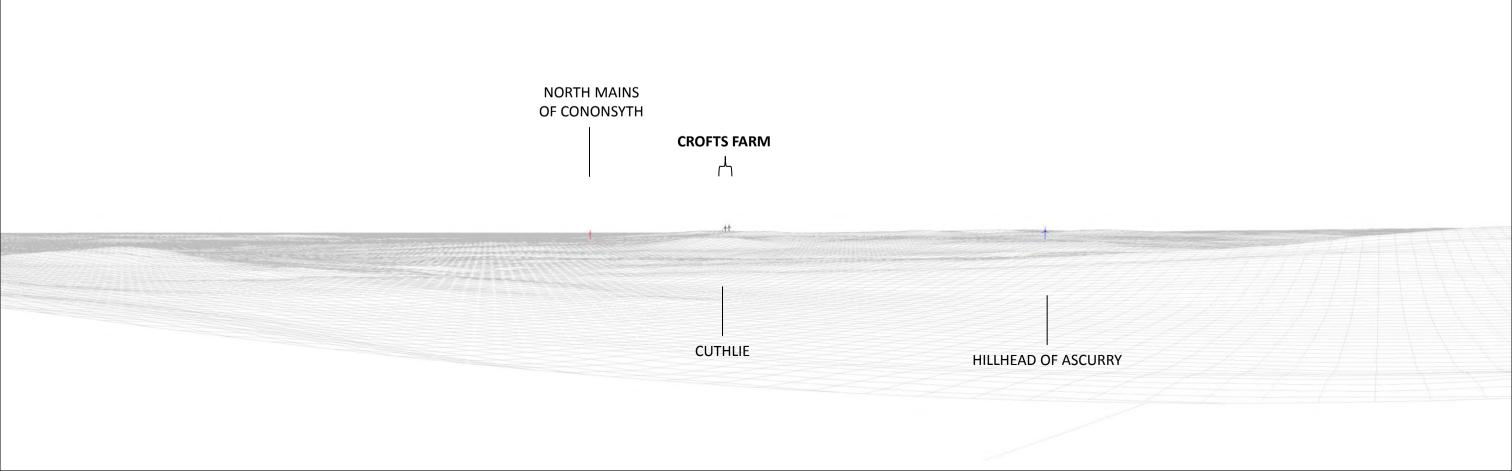


26° VIEWING ANGLE 500MM VIEWING DISTANCE

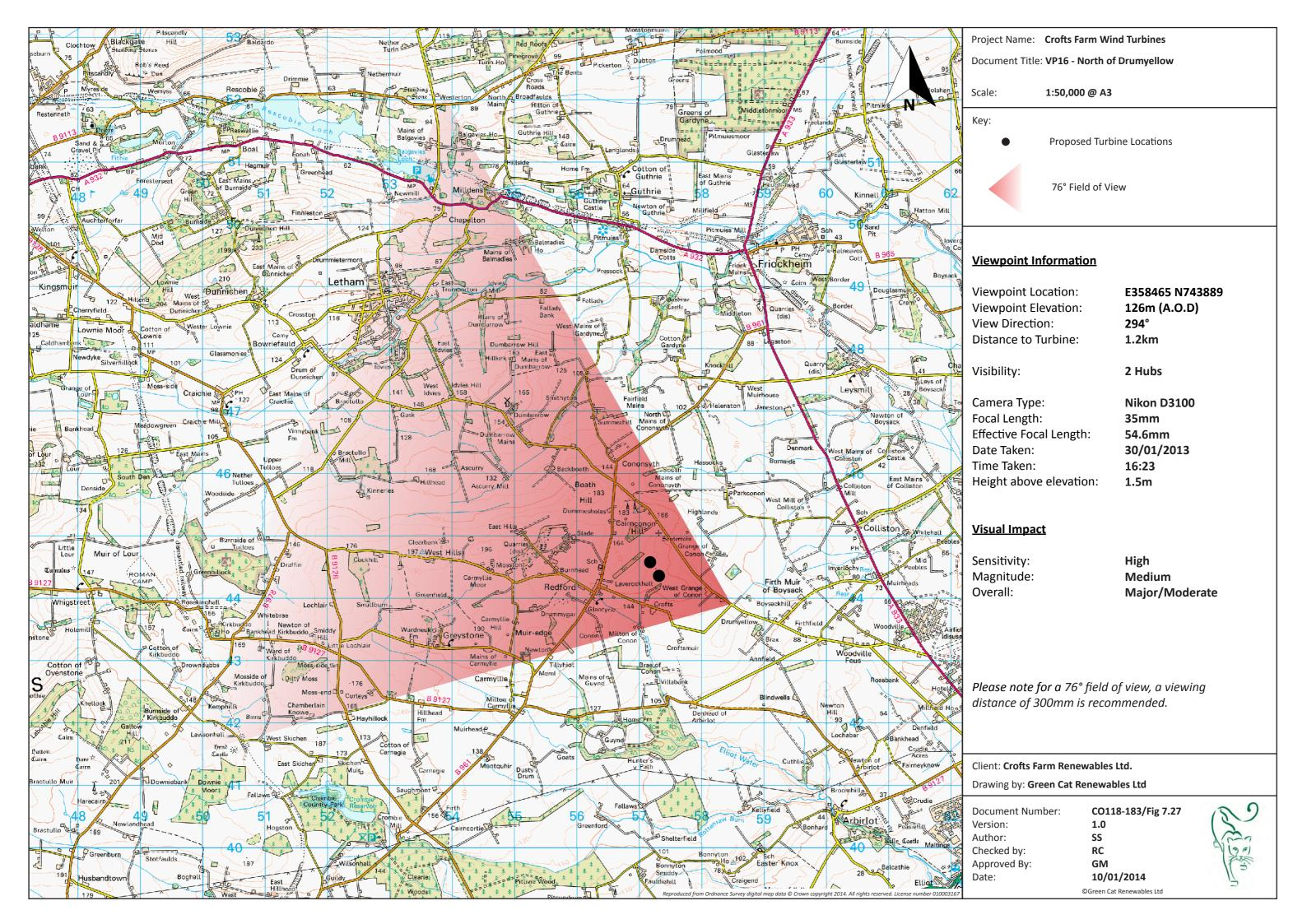




VP15 TURIN HILL - WIRELINE DRAWING




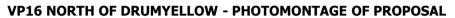






VP16 NORTH OF DRUMYELLOW - WIRELINE DRAWING



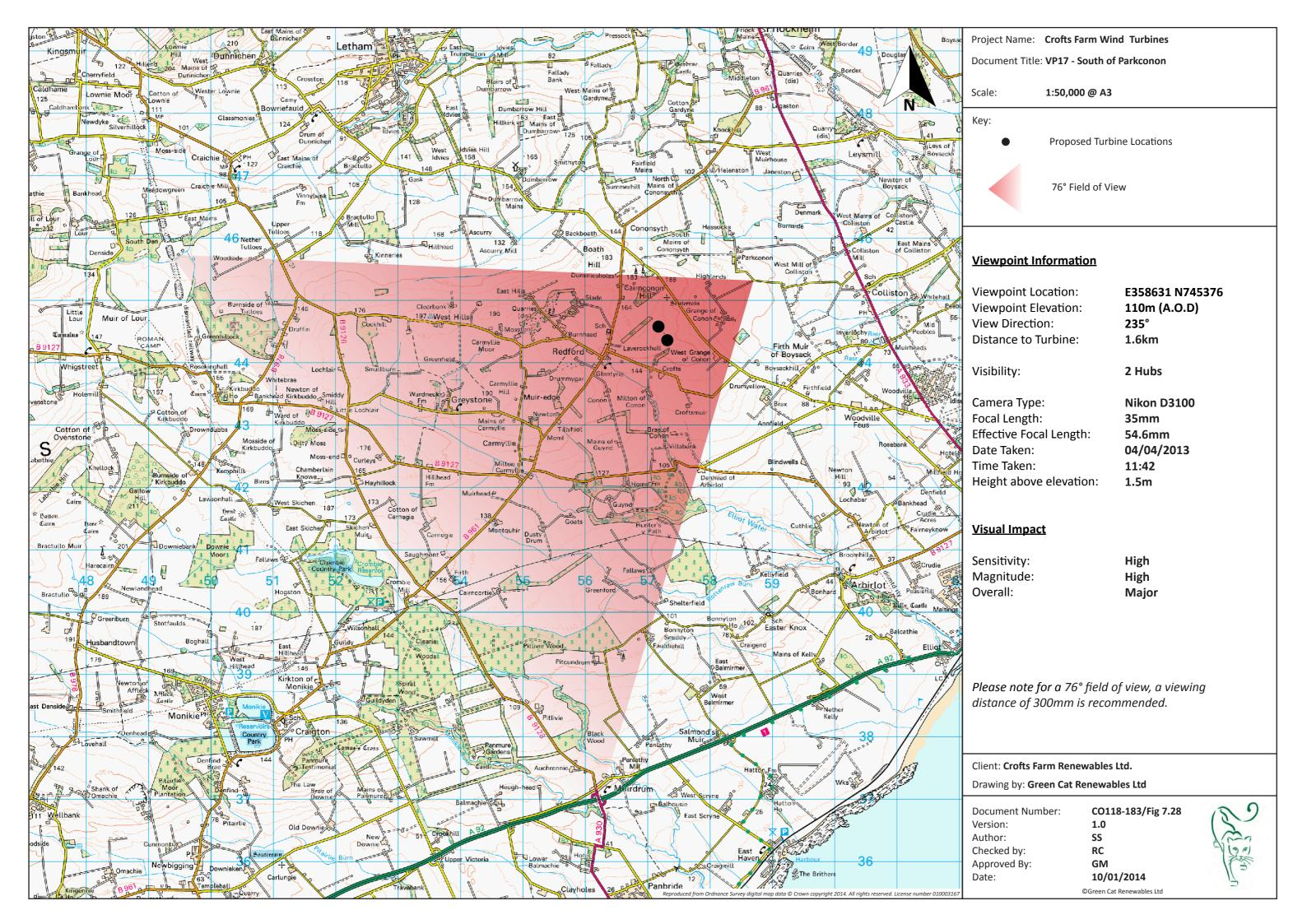




VP16 NORTH OF DRUMYELLOW – 70MM PHOTOMONTAGE OF PROPOSAL



26° VIEWING ANGLE 500MM VIEWING DISTANCE





VP17 SOUTH OF PARKCONON - WIRELINE DRAWING



VP17 SOUTH OF PARKCONON – 70MM PHOTOMONTAGE OF PROPOSAL



26° VIEWING ANGLE 500MM VIEWING DISTANCE