

Angus Council N

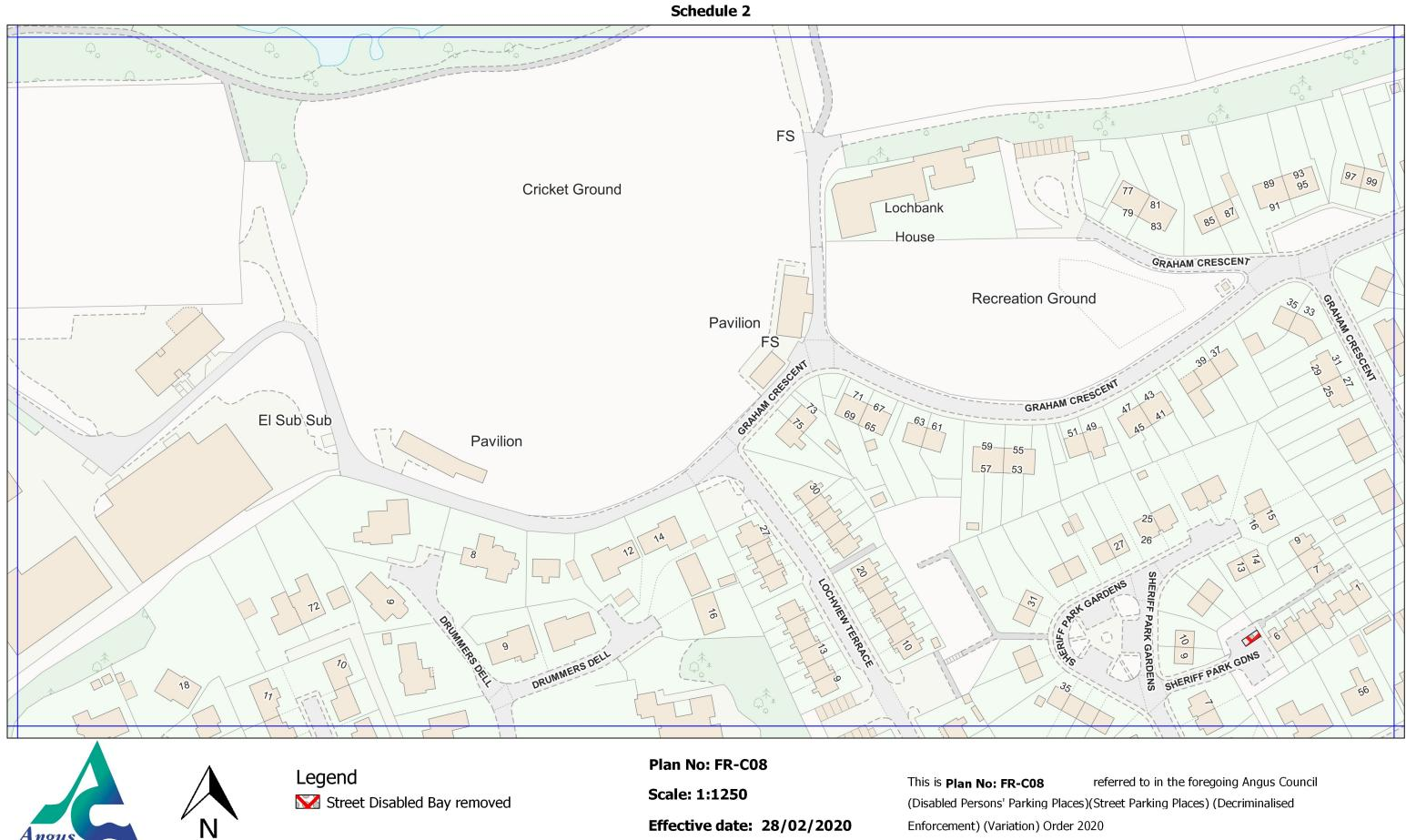


Disabled bay: Blue badge holders onlyStreet Disabled Bay removed

Plan No: FR-C06a Scale: 1:1250 Effective date: 28/02/2020

This is **Plan No: FR-C06a** referred to in the foregoing Angus Council (Disabled Persons' Parking Places)(Street Parking Places) (Decriminalised Enforcement) (Variation) Order 2020

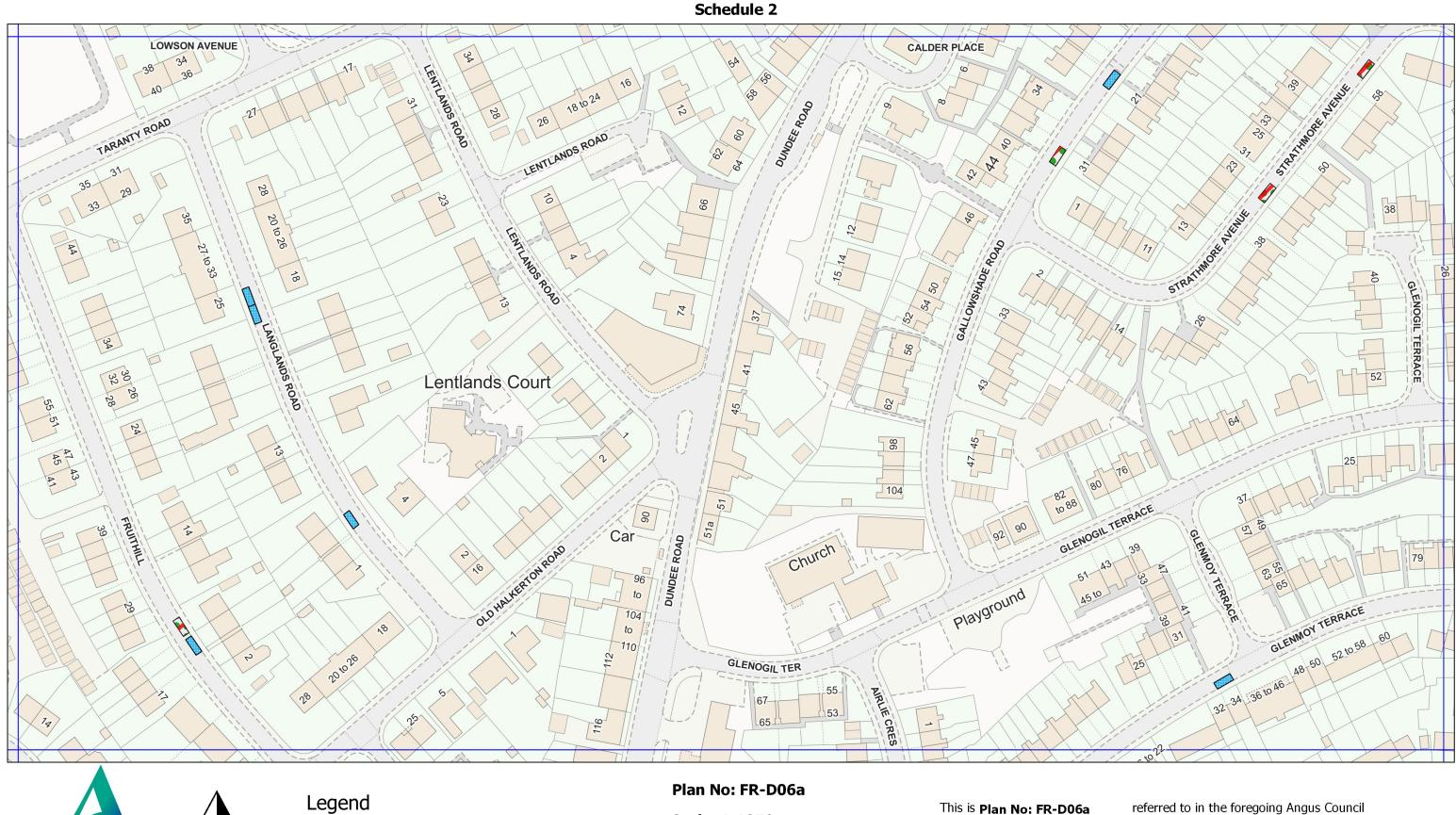
Contains Ordnance Survey data © Crown copyright and database right 2018. All rights reserved. 100023404.



Contains Ordnance Survey data © Crown copyright and database right 2018. All rights reserved. 100023404.

Angu

Council



Disabled bay: Blue badge holders onlyStreet Disabled Bay removed

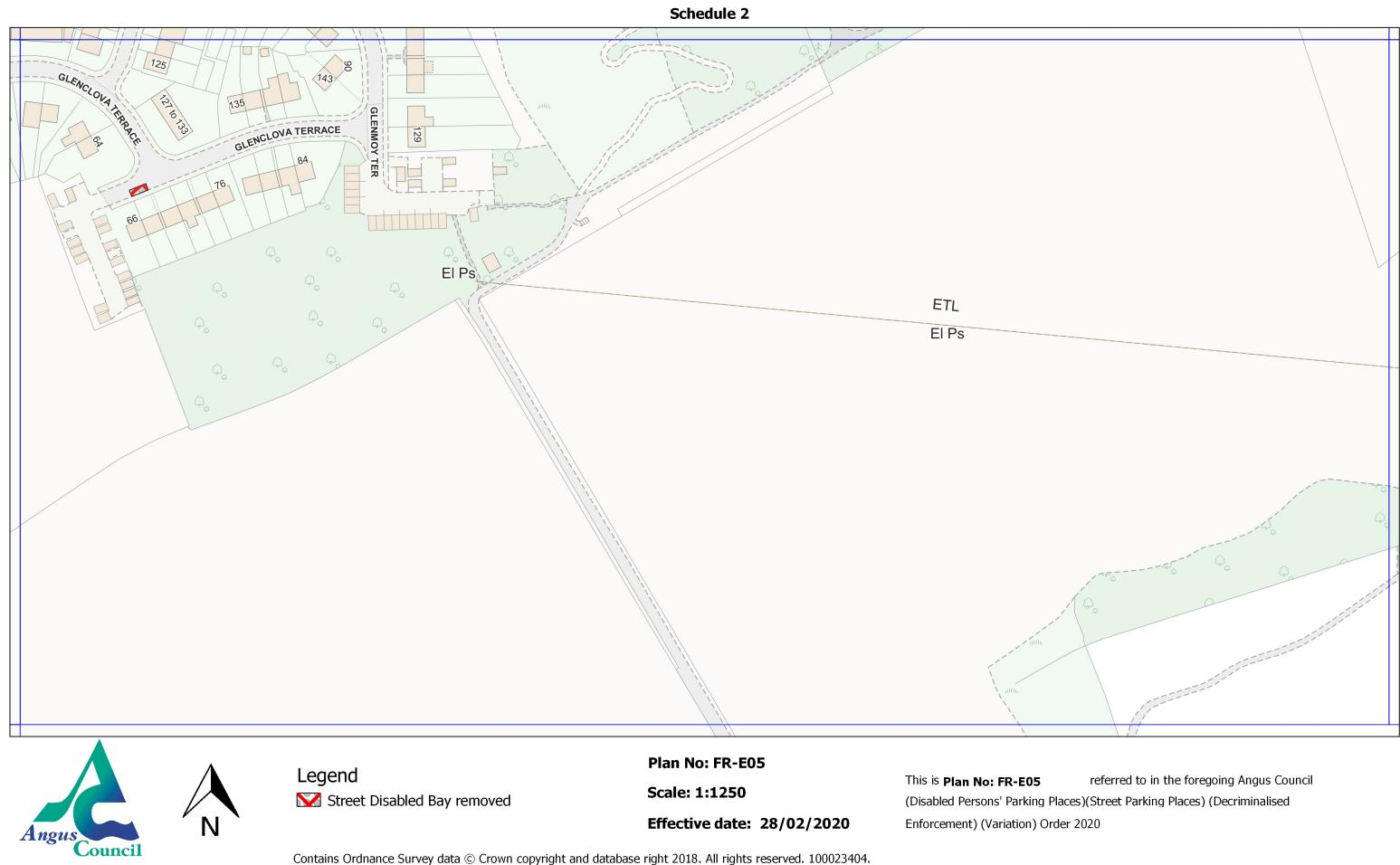
Ν

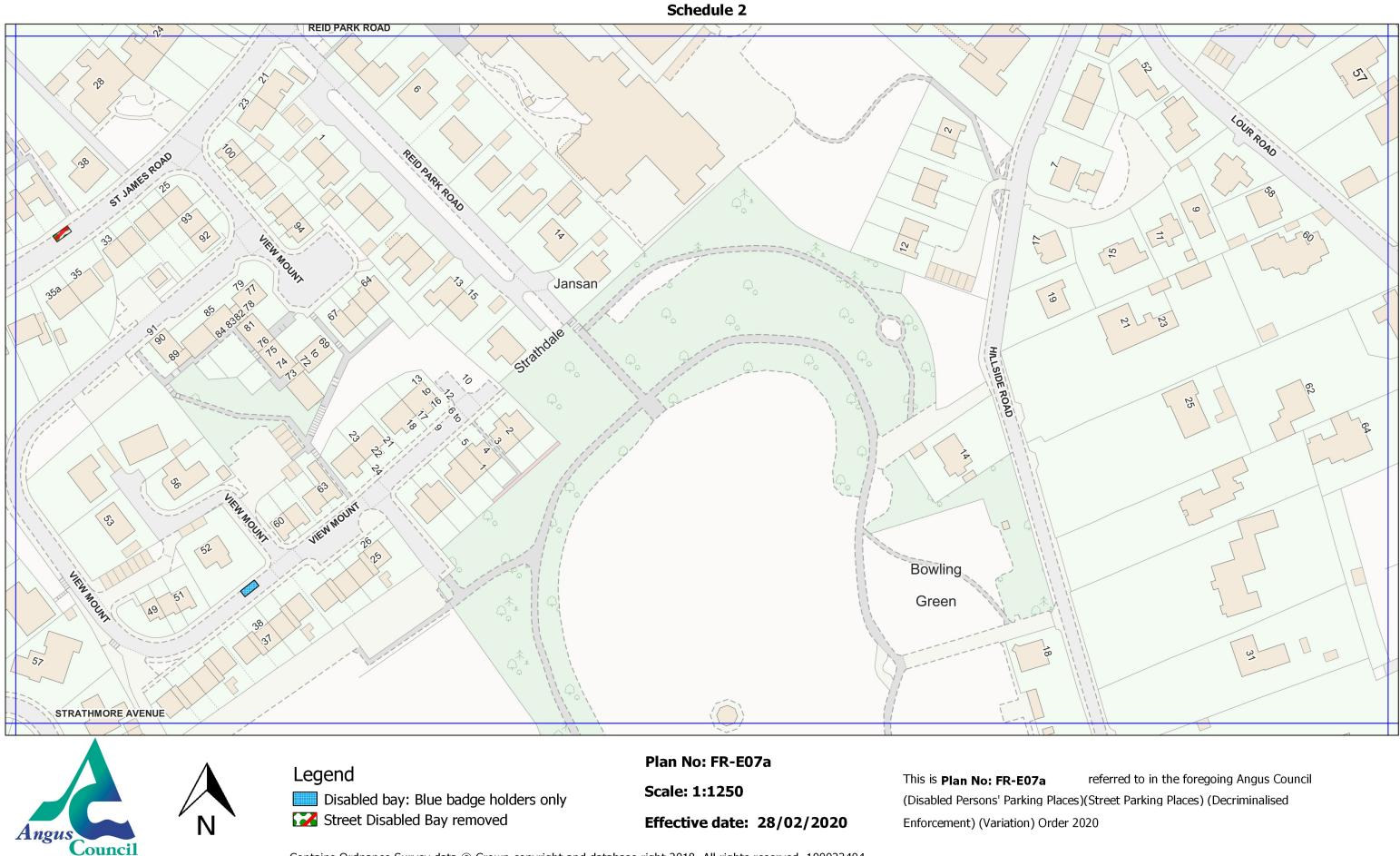
Angu

Council

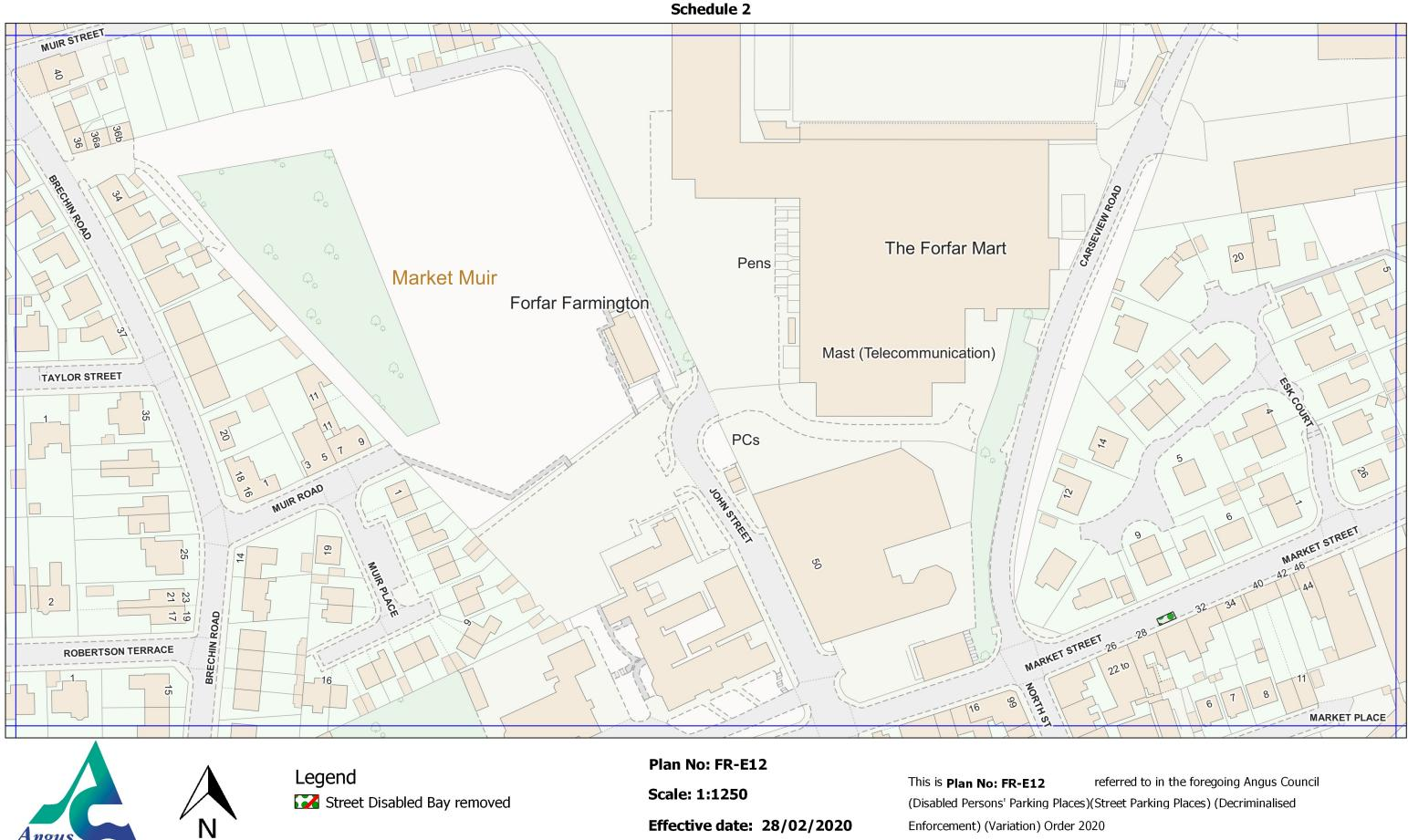
Scale: 1:1250 Effective date: 28/02/2020 This is **Plan No: FR-D06a** referred to in the foregoing Angus Council (Disabled Persons' Parking Places)(Street Parking Places) (Decriminalised Enforcement) (Variation) Order 2020

Contains Ordnance Survey data © Crown copyright and database right 2018. All rights reserved. 100023404.





Contains Ordnance Survey data © Crown copyright and database right 2018. All rights reserved. 100023404.



Contains Ordnance Survey data © Crown copyright and database right 2018. All rights reserved. 100023404.

Angu

Council