Scott McFarlane

Angus Council

Please accept my e-petition and handwritten petition sheets regarding the renaming of Cumberland Close in Kirriemuir. Firstly, this petition is not politically motivated nor influenced by any other individual or party. I have spent many hours researching this subject and concluded that this name was chosen and paid for, like many others in Kirriemuir in 1909. I have enclosed many interesting facts and the timeline of the changes that were bought and paid for by a native of Kirriemuir.

The source of my information was obtained from books, Angus archives and the local library.

In my submission paperwork you will find the name John Gordon, born Kirriemuir 1854. John Gordon headed south, became successful and went on to become the Conservative Lord mayor of Leeds, this man chose to change various street names on return to his native Kirriemuir and paid the town counsil for the pleasure. I believe his motivation to change the name to Cumberland Close was, to honour the memory of Butcher Cumberland and remind the townsfolk of his presence in Kirriemuir.

I do hope you read all the paperwork I have submitted, as well as the article from the National newspaper. The National ran two articles on the subject and The Courier also printed a sympathetic article. Both publications have asked me to keep them updated on my progress.

I met with my MP Dave Doogan and he agreed with what I was doing and wished me luck. Dave Doogan also mentioned that this could be funded from the Kirriemuir and Dean common good fund.

I propose to rename this location Visocchi's close, in honour of the Visocchi family who served the wee red toon for nearly 80 years. The family who still own 6 Cumberland Close have given me their blessing. I also have the signatures of Michael and Elena Visocchi on my petition. Michael and Elena were the last in the family to trade in the ice cream parlour. At no point have the Visocchi family approached me, rather I approached them with my suggestion.

At present we have a close in Kirriemuir named after a mass murderer which is a scar on the face of our town. We do not need a reminder of this man and his truly awful crimes against humanity. In stark contrast we have the Visocchi family, Italian immigrants who brought their customs and culture to Kirriemuir in 1930. The Visocchi family brought joy, employment and happiness to the town and it would be fitting to remember them for their significant contribution to Kirriemuir over many years. The Visocchi family were an integral part of the square in Kirrlemuir serving the public with their cafeteria, famous ice cream, fish and chips and even a 500 seat cinema. The Visocchi family were a very charitable and kind family and their soda fountain served as a youth club for generations of children and teenagers for many generations, the inclusivity of the population of Kirriemuir also played a part in the welcoming of the Visocchi family and many warm relationships were formed with the family over the years.

I would urge you to consider this change of street name and look forward to hearing from you in future.

Yours sincerely



Scott McFarlane

EPETITION 716

Renaming of Cumberland Close, Kirriemuir



Started

16 April 2023

Why this petition matters



This location was named after the Duke of Cumberland who stayed overnight in the original Gairie inn on the site.

The Duke, known as butcher Cumberland led his Kingston horse brigade and Kerrs dragoons from Culloden, passing through the glens of Angus, raping and murdering men, women and children with no quarter given.

We find it highly offensive that we celebrate the memory of this man in our proud town and would like the name changed to reflect good and not evil.

We the undersigned would urge the authorities to change the name of Cumberland Close in Kirriemuir.

Prince William, Duke of Cumberland

Commander



Prince William Augustus, Duke of Cumberland KG KB FRS, was the third and youngest son of King George II of Great Britain and Ireland and his wife, Caroline of With the Royal troops desirably stirred up for the occasion, Cumberland's plan for victory was falling in to place. On this fateful day, he and his men would commit large scale atrocities on and off the battlefield, killing and wounding not only the Jacobite forces but also those who retreated, as well as innocent bystanders.

The bloodthirsty campaign to finish the Jacobites did not end on the battlefield. Whilst securing his victory, Cumberland gave orders from his headquarters, sending out several contingents of troops, backed by the Royal Navy.

The instructions were to effectively wipe-out and destroy any semblance of life in the Highlands, in what could be described as a genocide of sorts, played out by Royal soldiers setting alight to homes, murdering, imprisoning and raping as they meticulously carried out their instructions.

Sandy Whitecross, a native, who became an ardent apostle and intimate friend of the reformer John Knox, quartered here on his arrival. Afterwards he was stoned to death by the Popish mob whom he endeavoured to convert to the faith he had espoused in 1649.

It was also graced (?) by the presence of the Duke of Cumberland while on his butchering career here during the Rebellion of 1745.

A good deal of the switch-back sensation is experienced while doing Thrums. "The Tnowe-heid" is down and then up, by way of the Tannage Brae—the house of Jamie Donaldson, "Kirrie's oracle."

St. Malcolm's Wynd (Airlie Street) leads on to Back Wynd (Reform Street). The Manse Close is allied to the past by its connection with the ingenious David Sands. He was so skilful a weaver that he wove three shirts without a seam. He completely finished them in the loom, with buttons, button-holes, hemming and stitching, also putting ruffles on them. One was sent to the King—Charles L, another to the Duke of Athol, and the third to the Society for Encouraging Arts and Manufactures. The whole benefit he reaped was £5. He also wove cloth for staymakers, double and stitched, thus saving every part of their labour, except shaping and putting in the whalebone.

In 1798 a Company of Volunteers was raised here, which was commanded by Captain James Sands (James, great grandson to David), with Messrs Douglas and Couper as Lieutenants. When the Duke of Portland's letter was read to the men by their Captain they answered the request it contained with three cheers, and an offer of their services to any part of Great Britain, or wheresoever their officers would lead them!

EXTRACT
FROM
THRUMS AND
ITS GLENS
1896

EXCERPT FROM
THE REGALITY
OF KIRRIEMUIR
ALAN REID




In old days this entire western section of the town was a nest of small public-houses, workshops, and brew-seats with their attendant kilns, some of which are remembered by their names in certain portions of the locality. Millar's Lane, a title borrowed as in many other cases from an owner or prominent occupier, was known of old as Burial Wynd. Funerals from the west approached the Parish Churchyard by this narrow avenue, and many a funeral party forgot their woes within its old Gairie Inn when their mournful duties were over. This ancient hostelry is still in use as business premises, and is well worthy of attention. There is a tradition, of some repute, that when the Duke of Cumberland was scouring the glens for rebels, after Culloden, he slept one night within its humble walls. It is one of the



Fireplace Lintel, Old Gairie Inn.

oldest houses in the town, and shows its age on a lintel dated 1603, which remains in situ over the old kitchen fireplace. The house was used as an inn till 1879, and kept its old thatch roof till about fifteen years ago, when it was slated, and otherwise "improved" almost beyond recognition.

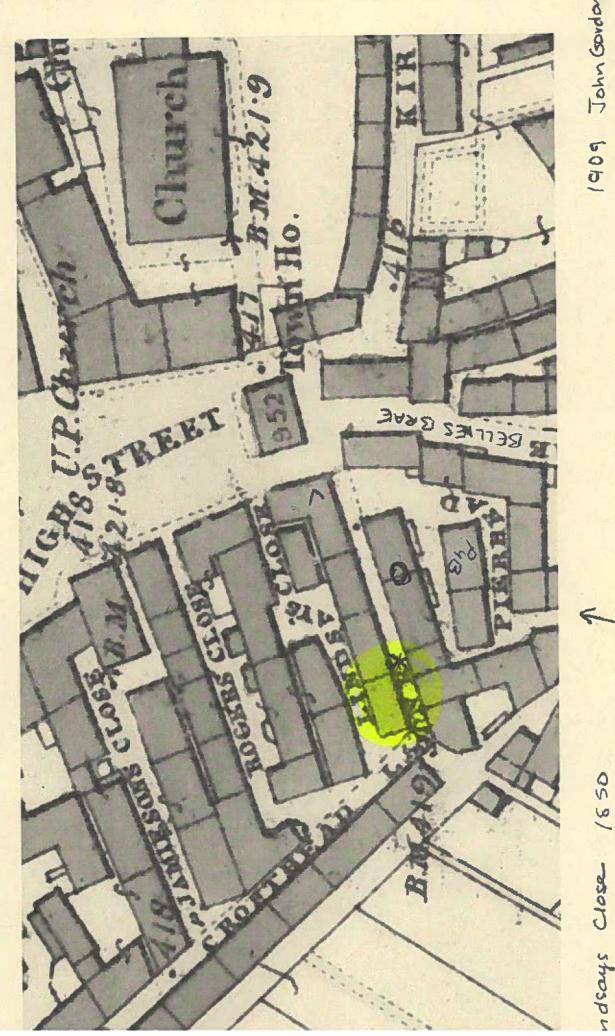
From the friable nature of the Old Red Sandstone, the buildings are apt to assume a dilapidated appearance that



MILLERS GROCERS SINCE DEMOLISHED.

THIS IS NOW THE CAR PARK LEADING

TO CUMBERLAND CLOSE.



0 1921/22

1909 John Gordon Made changes (not cumbe

183

2 Gaine Inn - door date?

Jespies clase 1880

e of old Gairie Inn - 1603

is Wynd.

Lindsays Close

IRKWYND

arch Wynd. Marriage lintel 'IF

NOWEHEAD

NOWEHEAD CRESCENT

op store in Glamis Road, was O's and 70's and started to offer

ground running along the north iemuir to Meikle Mill road.

SURE CENTRE

- 1989.

lames Lennie, were the landlords) of the Crown Hotel. The Crown d its name to the Ogilvy Arms in

LILYBANK

ade of Brae, between Brechin arywell Brae. Now converted to

Follows the route of the Gairie Burn from the Denhead to the Old Forfar Road.

Between Glamis Road and Slade Road. Named after the Lindsay manufacturers who owned most of the property. The 1862 VR shows that James Lindsay (Sen. & Jnr.) had 24 tenants;

Henry Lindsay (Wester Logie) had 13 tenants; Alexander Lindsay and David Lindsay had 14 tenants between them.

LINDSAY'S CLOSE

From High Street to Crofthead in 1851 Census (site of the Old Gairie Inn) see also Millar's Wynd. Now known as Cumberland Close.

LISDEN

GARDENS

LITTLE

HERDHILL

LINEAR PATH

LINDSAY STREET

Houses built off Brechin Road in former garden amenity ground of Lisden House.

Farm off the Westmuir Road.

Houses built 2007. This is the first street name in the district to apply the word WAY however it is appropriate, as it lies not far off the line of the Roman via which passed through on its route past the Cloack Mill to the camp at Inverquharity.

LITTLE HERDHILL WAY

LITTLE ROADIE

(The), Southmuir - A path from the Dykies to Glamis Road.

(also known as the Narrow Roods). Lower part of the Roods from High Street. Home of Star Rock shop since 1833.

At the junction of the Glengate and Cortachy Road. Takes its name from the mill at the top of the Den and would have been water driven from the outflow from Kinnordy Loch. The mill lade is

See Distillery.

the outflow from Kinnordy Loch. The mill lade is still visible below the Coffin Brig. Mentioned in 1841 Census. Houses built 1961 to 1998.

LOCH MILL

LITTLE ROODS

GEORGE PLACE

This was in the Brechin Road vicinity according to a Scouting Certificate of 1910.

GILLESPIE'S CLOSE

This was another name for Cumberland Close and Lindsay's Close. The street took its name from David Gillespie, the publican of the Old Gairie Inn. David Gillespie moved out from

here about 1880, to his New Gairie Inn at the corner of School Wynd and Marywell Brae. His daughter and son-in-law Mr Jack Graham carried on the New Gairie Inn for a number of years. See the dated lintel, which came from the Old Gairie Inn, at the back door of the Visocchi's.

GILLESPIE'S LANE

Probably the same as Gillespie's Close.

GLADSTONE

GLAMIS ROAD

These were 4 cottages at West Town End (Part of Claypit or Claypit acre according to a pre-1887 Sasine). The houses were built in the 1880's and named after the PM of the time - Prime Minister W E Gladstone of Fasque.

TERRACE

Southmuir - From the Moon, southward towards the neighbouring village of Glamis. BUILDINGS Window in Thrums; St Andrew's Church built 1903; Webster's Seminary built 1836, closed

2000-1; burnt down 2006 & demolished 2007; and South Parish Church built 1836. The building erected in 1853 (appears to have only been a jail from about 1885 to 1895) prior to the Reform St Police Station being opened. See Webster's Seminary.

GLASSWELL'S CAIRN

Boundary marker at the western boundary (Herdhill) of the estate of Glasswell and Tarbirns.

Possibly Glas-bhaile, green fermtoun, farm on the east side of the town.

GLASSWELL

GLEBE

(The) - North of Reform Street (Now Rosefield Gardens) including the grounds of Day Care. 4 acres of ground to the north of Reform Street, from the Roods in the west including the Manse

(now Glebe House) to Glebe Terrace on Brechin Road.

GLEBE

Off Rosefield, A in the former ga

GLEF

Off Brechin Ro constructed in 1

Runs from the F from the High S Park). Contains Hall (former St 65 used to con former floodlig of first post off

Built as a place Church of Scot

duplication in of the principa

of considerable antiquity; but the date of its charter of erection is unknown."

it is a source of pride that Kirriemarians have always regarded the old names as part of their heritage and it is in that spirit that we seek to record many of the old names and attempt to explain the origins of some of the more recent ones as well.

We are not the first to be concerned with the recording of the names.

It is interesting to note from an article re-published in the 'Kirriemuir Observer' on 2 January 1925, that the Street Names of the town of Kirrie were "painted on glass" way back in 1866.

BACK TO THE OLD NAME

Then in September 1909, the Town Council received a suggestion from Mr John Gordon, ex Mayor of Leeds, but a native born on 12 November 1854 in Kirriemuir, to revert to the old names of the streets in Kirriemuir, and should they agree to this, he would defray all expenses connected therewith.

The Town Council accepted the offer and the changes made were as follows: -

The Roods instead of Roods Street;

Tillyloss for Newton Bank

Schoolwynd for James Street

Marywell Brae for Marywell Street

Bellies Brae for Baillie Street

Tannage Brae for Bridge Street

Glengate and Denhead for Glengate Street

St. Malcolm's Wynd for Airlie Street

Seceder's Close for Kirk Close

and

Crofthead for Croft Terrace.

STREET KIRRIEMUIR NAMES

DAVID ORR

OLD NAME

NEW NAME

Alphat

ADAM GEORG

Northmuir - Off Shiell for 'retired country fol just after Northmuir Burgh Boundary .

AIRLIE S

referred to in a Sasine Fenton of Airlie Squar

AIRLIE S

ALMSF

Off The Roods, about the property of Jan 1884 Valuation Roll

ANDERSO

Northmuir - Off Ar

Northmuir - Bei Cortachy Road. Off Tannage Brae. 84 residents in the 1871 Census.

CROFTHEAD or CRAFTHEAD

CROSS STREET

Northmuir - Shown in 1881 census, probably led between Shielhill Road and Cortachy Road.

Between High Street and Crofthead it was known in the 1850's as Lindsay's Close. Site of 'Old Gairie Inn.' The Duke of Cumberland ('Butcher' of Culloden) is reputed to have stayed

CUMBERLAND CLOSE

for one night in this old inn when he was in the area searching for refugees in the glens after the fateful fight - hence the name. See also Gillespie's Close.

CUTTLE WELL

It was a favourite trysting place in a wooded dell in the Den by the Gairie Burn, at the head of the Den. Colin Sievewright (1819-1894) in his poem "The Banks of Gairy" says:

"When early summer's verdant smile Bedecks the woody dell, Where flows the Gairy's little stream, Where springs the Cuttle Well. The streamlet sparkles in the sun, The ivy evergreen Climbs o'er the rocks, and adds it rich Dark beauty to the scene. A little further up the stream, His grandsons show us still The place where lived in former days The miller of Clock mill: And here, 'tis said, the Roman hosts Displayed their burnished spears When marching to the north to crush The hardy mountaineers."

DAISY BANK

Complimentary name for houses at Quarrybank. or Damie. Farm off of R Maryton, beside the Gai Stones of Balmuckety" the road from this farm Fletcherfield cottar hous railway was being laid.

DAVID DON LAND

Westmuir - This street Lawson who as a young just north of these ho owned this piece of k here. David Lawson bu the farm at Hillhead, for 2007.

DAVID SI CONVALESCE

1938 and finally demo

Southmuir - Off Gla to the burgh of Kir or recreation groun solicitor: "ground a Road to be held an playground." It was George Sampson's n

Off Rosefield Garder Church Manse at the

DELUIN

ECTION

ALL PAPERS

irse and Taste

d PER PIECE

Borders to Match ays in Stock.

nmed Free.

Sent—Town atry.

int, High Gloss in Colours for Inside Namo Black for ily Black-Leading, r Floors and all in Stock.

tewart

er & Glazier, KIRRIEMUIR.

Pan Loaves

ach.

RTS, 1d each.

ISON'S

Kirrie Street Names.

Some That Are Unfamiliar. question of

CAN YOU PLACE THEM ALL?

For its size Kirriemuir has a remarkable number of streets (so called), closes and lanes, and it is safe to say many people living at one end of the town are quite unfamiliar with the street names at the other.

How many people, for instance, could say offhand where Elspitacre is? or Hobart Street, or Gairie Place, or Croft Lane, or Church Lane, or Mill Road, or Hillbank Terrace, or Kilnbank Lane, or Kirktonhill Road, or Milne's Row, or Douglas Street, or Victoria Place, or Webster Place, or Viewbank Terrace.

These are a few at random. People living near or having friends in these places, or passing them daily will know them at once, but it is certain that many people could not fix their position without recourse to considerable thought.

There are 81 named streets, closes, lanes, and "lands" in Kirriemuir, and the town is honeycombed with them in parts. Many of them are cul-de-sacs and mere frontages to dwelling-houses, and they can only be called streets as courtesy titles.

A Unique Feature.

A unique feature is that street names are given to blocks of buildings—Den Terrace, Gladstone Place, Glebe Terrace, Gordon Place, King Edward Place, Mulroy Place, Victoria Place,

at chanter has high ho band worth to compens money exp

Some of apt pupils opening for girls of invited.

Spoiling

Mena

OFFENI

At Kirri day a vag option of charge of reting a lipleaded grant to present to

Mr G said that in called at officer's ho officer was come to ho would give house. about the public assised

Accused

Pan

S. Id each.

IN'S Bread each.

ning Rolls

TONGUE liced.

n Cookies

BUTTER per Cake.

Tea Bread

RED 4-lb., 11d.

d each.

CAKE

people could not fix their position with- went to prison. out recourse to considerable thought.

There are 8! named streets, closes, lanes, and "lands" in Kirriemuir, and said that the prethe town is honeycombed with them in parts. Many of them are cul-de-sacs and mere frontages to dwelling-houses, and they can only be called streets as courtesy titles.

A Unique Feature.

A unique feature is that street names are given to blocks of buildings—Den Terrace, Gladstone Place, Glebe Ter-race, Gordon Place, King Edward Place, Mulroy Place, Victoria Place, Viewbank Terrace, Watson Place, Websten's Lane, and Wilkie's Land, Barrie's Land (or Muckle Close), Milne's Land and the police h. (or Milne's Row), McGregor's Land, and Craik's Land.

There is history behind the street and one wonder

names of Kirriemuir.

In 1909 a wealthy native of the town the numbers cor bore the whole expense of changing the than now. If the street names, as they are now. Before to this abuse, I a then, they bore different names. St give a bad name Malcolm's Wynd, for instance, was holiday resort, in Airlie Street: School Wynd was James are legitimately c Street; Roods was Roods Street; Glen- I can only ask th gate was Glengate Street; Reform be imposed in th Street was Back Wynd; Bank Street was once called Mary Street; Marywell Brae coming notoriou was Marywell Street; Cumberland Close a few weeks ago was Lindsay's Close; Bank Lane was court for creating Cardiner's Close: Bellie's Brae was the Almshouse Bailie's Brae.

"Coercion Street."

The Glengate in these days stretched days' imprisonme from High Street to Gordon Park, now called Park Street (Coercion Street was another name, the result of an acrimon. GARDENS OPE ious lawsuit). The rest of what is now Glengate used to be called Westtownend, and stretched

bench.

Mr G. A. Ci called at the l officer's house. officer was at te come to his offic would give him Accuse house. about the house public assistance out and attend a

Accuse

Accused obje assistance offic demanded a line

There are a gr cases in Kiriemu advertised as a

admit him when ly accused was

By the courtes

ARTICLE FROM KIRRIE FREE PRESS FROM 18TH MAY 1933 RELATING TO NAME CHANGES BY JOHN GORDON. 17:04

... ? I

Municipal year	Lord Mayor (party nomination - electoral ward if councillor)	
1897-1898	Sir James Kitson, MP for Colne Valley, 1892 (Lib)	JoHa
1898-1899	Thomas Walter Harding (LUP)	(NATI
1899-1900	John Gordon (Con)	1854.
1900-1901	Frederick W. Lawson (?)	OF LE
1901-1902	Ambrose Edmund Butler (?)	HE PA
1902-1903	Sir John Ward ^[9] (?)	MANY
1903-1904	Arthur Currer Briggs	CUMBE

en.m.wikipedia.org — Private

JOHN GORDON

(NATIVE OF KIRRIEMUIR)

BORN 12TH NOVEMBER

1854. BECAME

CONSERVATIVE MAYOR

OF LEEDS, ON RETURN

TO HIS TOWN OF BIRTH

HE PAID THE TOWN

COUNCIL TO RENAME

MANY STREET NAMES

INCLUDING

CUMBERLAND CLOSE

FROM MILLER'S LANE

1d each.

N'S Bread ach.

ning Rolls

TONGUE Sliced.

m Cookies

BUTTER d per Cake.

d Tea Bread

/ERED

4-lb., 11d.

3d each.

NA CAKE lb.

KIRRIEMUIR.

A Unique Feature.

A unique feature is that street names are given to blocks of buildings-Den Terrace, Gladstone Place, Glebe Terrace, Gordon Place, King Edward Place, Mulroy Place, Victoria Place, Viewbank Terrace, Watson Place, Webster's Lane, and Wilkie's Land, Barrie's Land (or Muckle Close), Milne's Land (or Milne's Row), McGregor's Land, and Craik's Land.

There is history behind the street

names of Kirriemuir.

In 1909 a wealthy native of the town bore the whole expense of changing the street names, as they are now. Before then, they bore different names. St Malcolm's Wynd, for instance, was Airlie Street; School Wynd was James Street: Roods was Roods Street: Glengate was Glengate Street; Reform Street was Back Wynd; Bank Street was once called Mary Street; Marywell Brae was Marywell Street; Cumberland Close was Lindsay's Close; Bank Lane was Cardiner's Close; Bellie's Brae was Bailie's Brae.

"Coercion Street."

The Glengate in these days stretched from High Street to Gordon Park, now called Park Street (Coercion Street was another name, the result of an acrimonious lawsuit). The rest of what is now Glengate used to be called Westtownend, and stretched from Gordon Park to the foot of Walkerflat. Denhead, from thence to the burgh boundary at Lochmill, is practically unchanged.

Manywell Brae used to run where

Wilkie's factory now stands, but when Conthe factory was built the brae was divo its present position.

Wallbank used to take in all the ter-

public assist out and atte

Accused assistance demanded

and the po There are cases in Kir and one w advertised the number than now. to this abus give a ba holiday resc are legitima I can only a be imposed Bailie In coming not a few week court for cr the Almsh admit him ly accused The senten days' impri

GARDENS

By the co following g ic this sum the Qu Jursing):-

Cortach

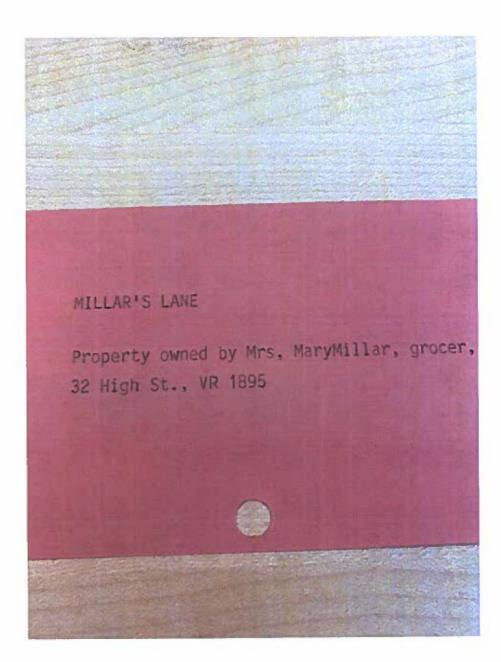
A SECTION OF STREET

1 1 11

40000

N PERSONAL PROPERTY.

or or accomplished that the



The memorial flagstone that honours the 3 local men who were awarded the VC for fighting for good against evil, 1914-1918, 1939 - 1945.

This memorial sits below one of the 3 signs paying homage to Cumberland. I believe this makes it even more imperative that we do the right thing and erase the location name.

